

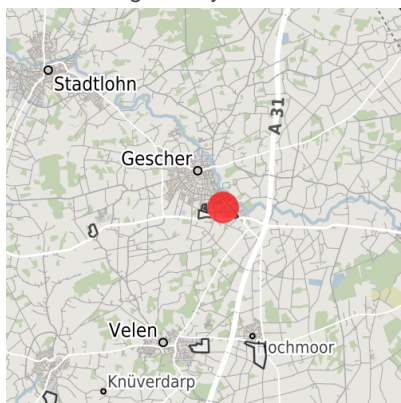
Factsheet parcel

Designation	Gewerbegebiet am Campus (No. 003)
Area size	1,070 m ²
City / district	Gescher, Borken

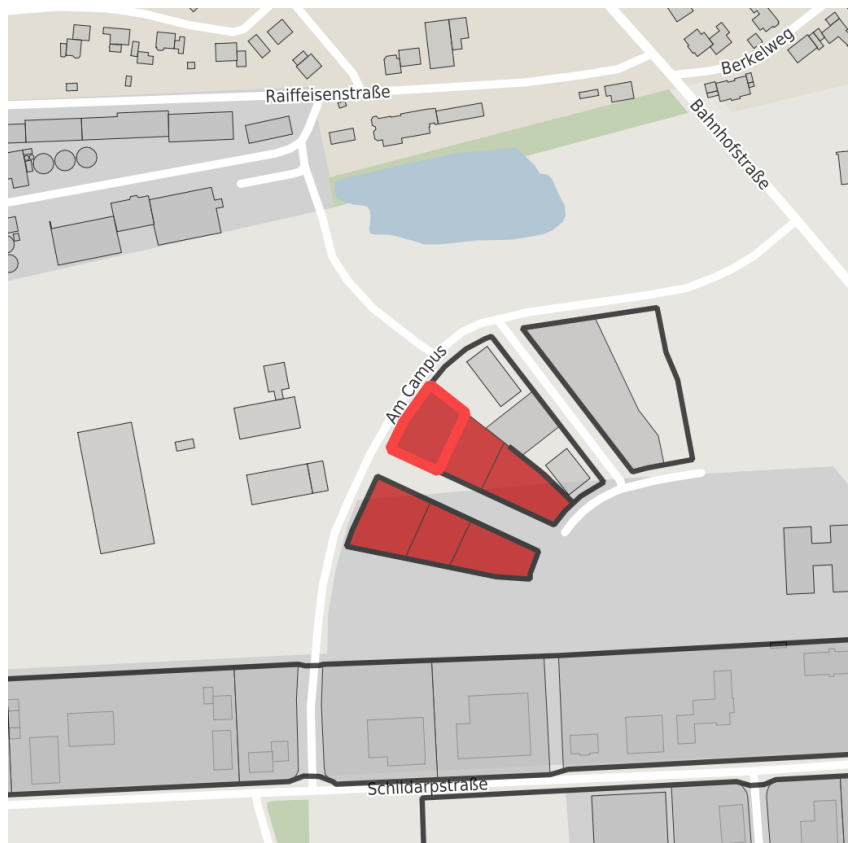
Map view



Location in germany








Location in municipality





Detail view

© [OpenStreetMap](#) contributors. Map view subject to exact measurement.

Availabilities

 Immediately available area	 Available area within short term (< 2 years)	 Available area within medium term (2-5 years)	 Available area within Long term (> 5 years)
 Not available area			

Other areas

 Private ownership	 Water area	 Rail area	 Street area
 Green area	 Living space	 disposal/supply infrastructure	 Other Area

Parcel

Area size	1,070 m ²
Price	On Demand
Availability	Immediately available area
Divisible	No
24h operation	No

Commercial zone

Location	
Regional important?	No

Transport connections

			Distance	
			[km]	[min]
Freeway	A31		0.5	2
	A43		22.0	25
	A1		45.0	40
Highway	B525		0.1	1
	B474		10.0	10
Airport	Flughafen Münster-Osnabrück (FMO)		75.0	55

Contact person



Mr. Kämmerer Christian Hübers
Glockenstadt Gescher
Finanzen und Immobilien
Marktplatz 1
48712 Gescher
NRW Deutschland
+49 (0)2542/60-229
huebers@gescher.de



Mrs. Wirtschaftsförderin Heike Twyhues
Glockenstadt Gescher
Stabsstelle Wirtschaftsförderung, PR, Marketing,
Tourismus
Marktplatz 1
48712 Gescher
NRW Deutschland
02542/60-221
twyhues@gescher.de



Mrs. Bürgermeisterin Anne Kortüm
Glockenstadt Gescher
Marktplatz 1
48712 Gescher
NRW Deutschland
02542/60-200
kortuem@gescher.de

