

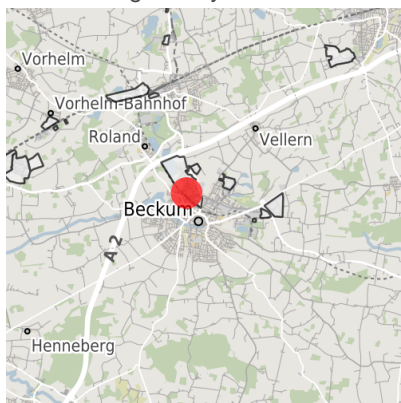
Factsheet parcel

Designation	Gewerbepark Grüner Weg (No. 035)
Area size	7,337 m ²
City / district	Beckum, Warendorf

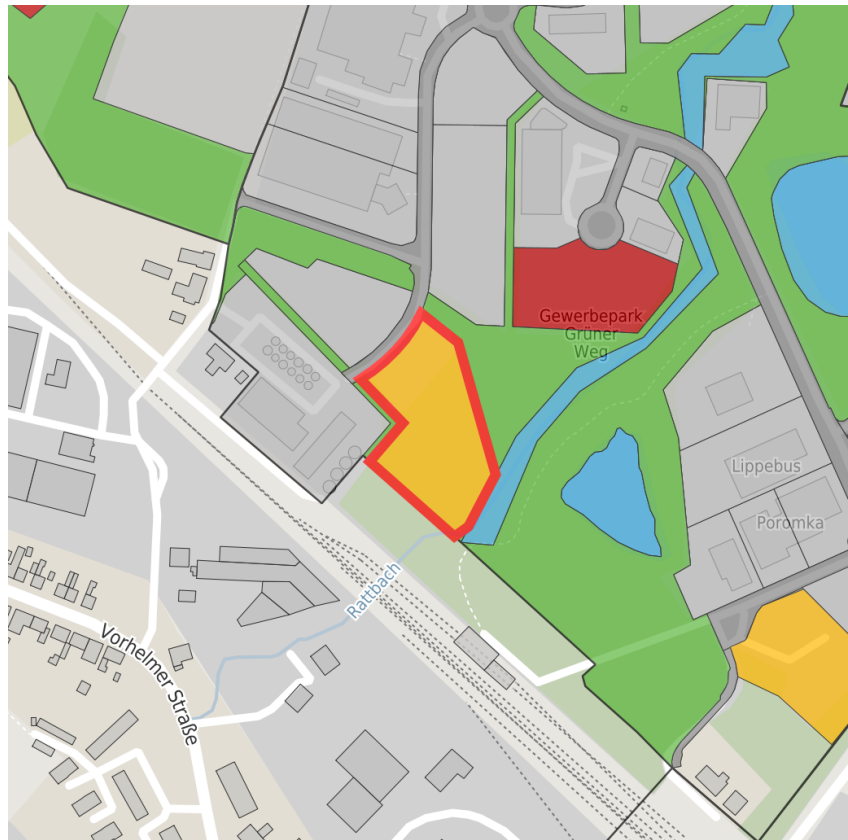
Map view



Location in germany



Location in municipality




Detail view

© [OpenStreetMap](#) contributors. Map view subject to exact measurement.

Availabilities

 Immediately available area	 Available area within short term (< 2 years)	 Available area within medium term (2-5 years)	 Available area within Long term (> 5 years)
 Not available area			

Other areas

 Private ownership	 Water area	 Rail area	 Street area
 Green area	 Living space	 disposal/supply infrastructure	 Other Area

Parcel

Area size	7,337 m ²
Price	On Demand
Availability	Available area within medium term (2-5 years)
Area designation	Commercial zone
Divisible	No
24h operation	No

Commercial zone

Location	
Regional important?	No

Transport connections

			Distance	
			[km]	[min]
Freeway	A 2		1.0	0
Highway	B 475		0.0	0
Airport	Dortmund		30.0	0
	Münster/Osnabrück		55.0	0
Port	Hamm		20.0	0
Rail freight	Hamm		15.0	0
Public transport	Neubeckum		5.0	0

Links

[Lageplan](#)

Contact person



Mrs. Anja Korte
 Stadt Beckum
 Wirtschaftsförderung
 Weststr. 46
 59269 Beckum
 NRW Deutschland
 0252129162
 Korte@beckum.de