

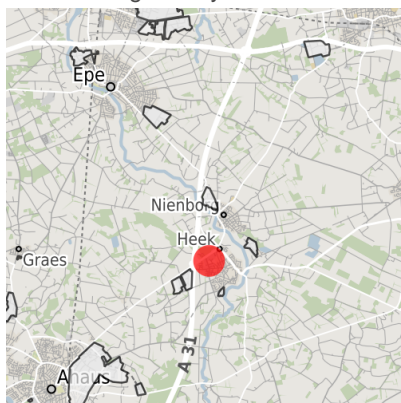
Factsheet parcel

Designation	Stroot (No. 008)
Area size	1,565 m ²
City / district	Heek, Borken

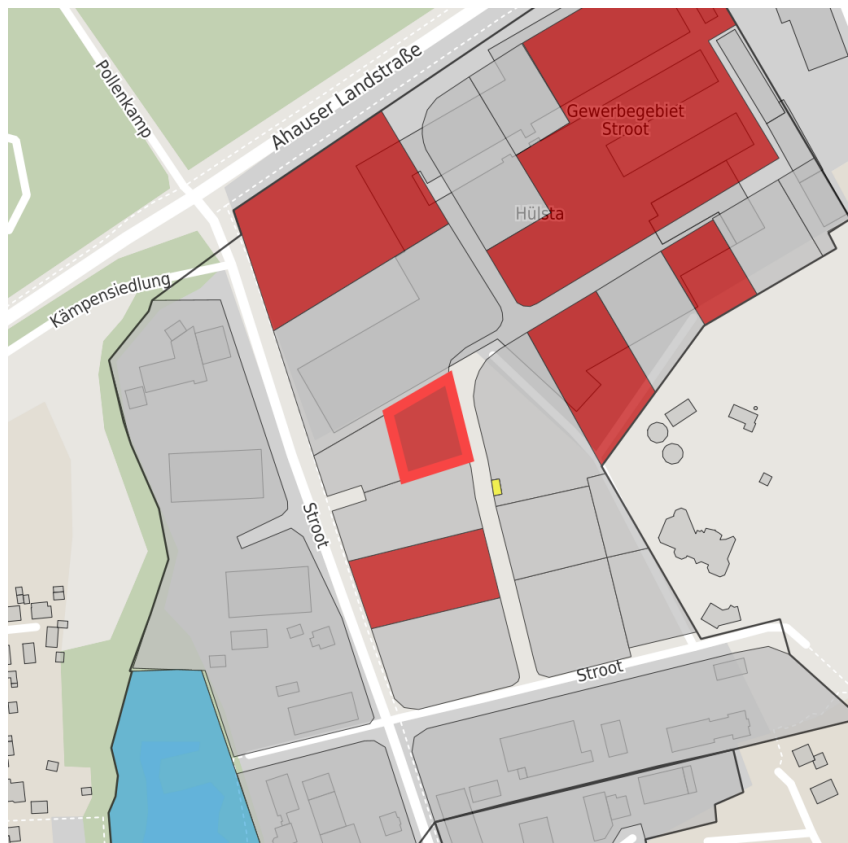
Map view



Location in germany



Location in municipality




Detail view

© [OpenStreetMap](https://www.openstreetmap.org/) contributors. Map view subject to exact measurement.

Availabilities

 Immediately available area	 Available area within short term (< 2 years)	 Available area within medium term (2-5 years)	 Available area within Long term (> 5 years)
 Not available area			

Other areas

 Private ownership	 Water area	 Rail area	 Street area
 Green area	 Living space	 disposal/supply infrastructure	 Other Area

Parcel

Area size	1,565 m ²
Price	On Demand
Availability	Immediately available area
Area designation	Commercial zone
Divisible	No
24h operation	No

Commercial zone

Location	Outskirts
Industrial tax multiplier	417.00 %
Regional important?	No

Transport connections

			Distance	
			[km]	[min]
Freeway	A31		0.5	
Highway	B70		0.5	
Airport	Münster/Osnabrück		50.0	52
Port	Enschede (NL)		25.0	30

Contact person

Mr. Heinz-Gerd Lenfers
Gemeinde Heek
Finanzen u. Liegenschaften
Bahnhofstr. 60
48619 Heek
NRW Deutschland
02568-930033
h.lenfers@heek.de

Mr. Herbert Gausling
Gemeinde Heek
Bauverwaltung
Bahnhofstr. 60
48619 Heek
NRW Deutschland
02568-930019
h.gausling@heek.de

Mr. Franz-Josef Weilinghoff
Gemeinde Heek
Bahnhofstr. 60
48619 Heek
+49 (0)2568 9300-32
info@heek.de